

#### ISAR – Denmark

Guisella Gacitúa, Nis Jepsen and Jacob Høyer

04/19/2024

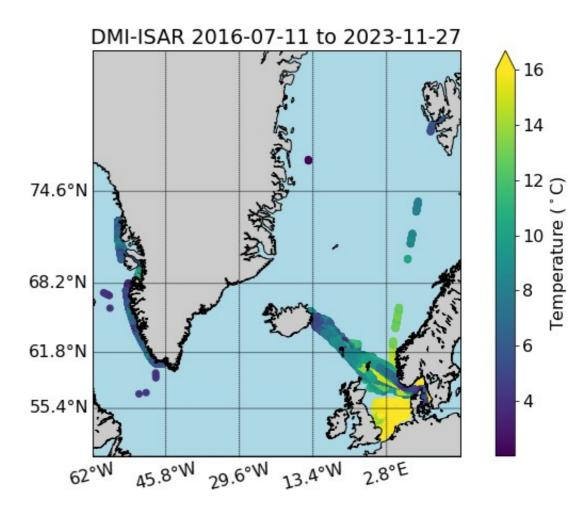


#### Outline

- Motivation and Scope
- FRM4STS results
- Ships4SST
- Future plans
- Conclusions

## Motivation and Scope

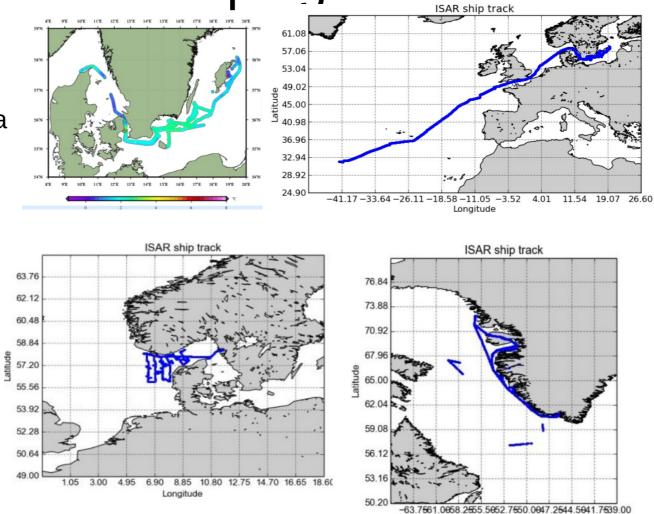
- Need for FRM SST at high latitudes
  - Uncertainty
  - · Cloud cover
  - Sparse in-situ observations (drifting buoys and Argo floats)



## Past scientific campaigns:

- RAL vessel: Irena Arctica
- Danish research
  Vessel, DANA
- Oden Icebreaker
- Danish Defence
  Vessel: Einar
  Mikkelsen

Danish Meteorological Institute



Longitude




#### FRM4STS water inter-comparisons

 2016 CEOS Laboratory IR Intercomparison, NPL, Hampton UK:




 2022 CEOS WGCV intercomparison campaign:



#### FRM4STS sea ice inter-comparison

March 30 – April 7, 2016

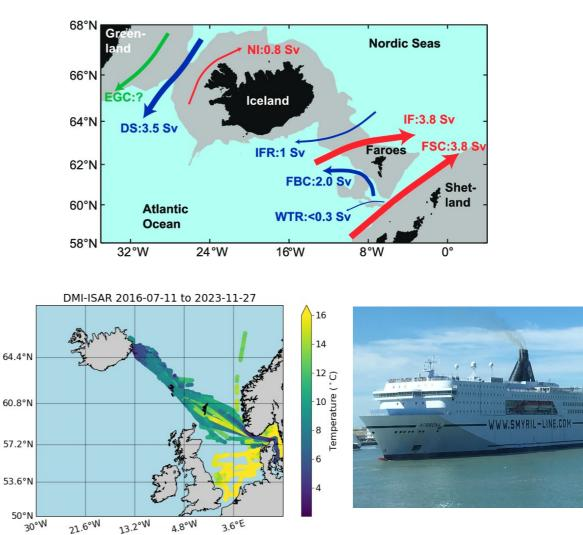
- 3 research teams and 6 TIR radiometers
- Other instruments:
  - Automatic Weather stations
  - Ice Mass balance buoys
  - Ocean buoys (T,S, Currents)
- Additional experiments:
  - Spatial variability
  - Freeze up experiment
  - Angular emissivity experiment





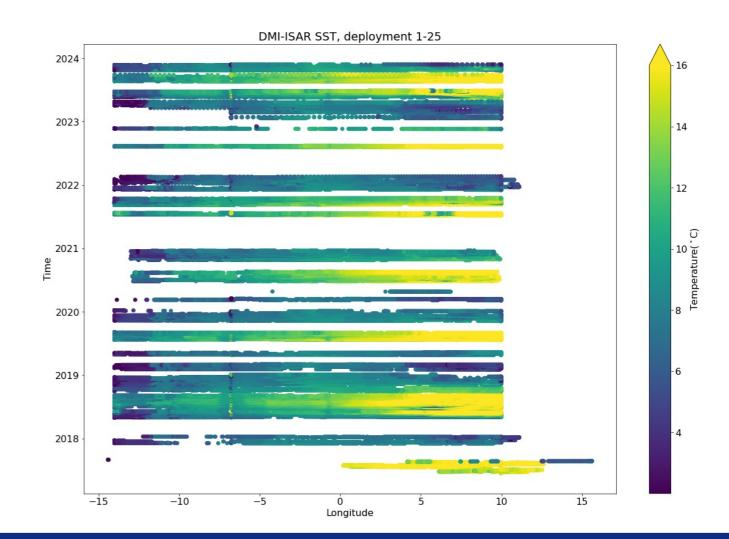
## Ships4SST – Operational Deployments

- Ongoing since December 2017
- DMI ISAR installed on Smyril line ferry Norröna
- Routine operations between Denmark, The Faroe Islands and Iceland
- Monitoring the Atlantic inflow to the Nordic Seas, AMOC



# Ships4SST – Operational Deployments

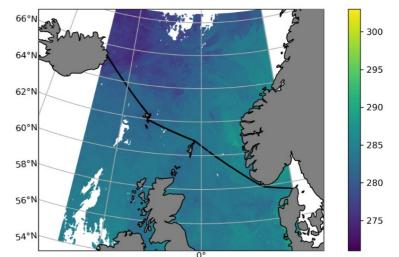
- Round time: 1 week
- Year round service
- Servicing and calibration: 2-3 months
- 26 deployments to date
- Routine calibration and data processing
- Deliver to Ifremer ftp server



#### **TIR-PMW** inter-comparison

- Important for existing CDRs and for homogenisation of future reference missions (e.g. SLSTR vs CIMR)
- TIR and PMW  $\rightarrow$  Skin vs. subskin
- Pilot inter-comparison performed over brackish waters in Copenhagen, Denmark, Jan. 2021
- Special focus on cold waters
- Analyzed data characteristics and uncertainty estimations of  $\mathsf{SST}_{\mathsf{MW}}$

Qty.	Radiometer type	Name	Wavelength $\mu m$	Frequency GHz	Bandwidth	Sea-view angle
2	TIR	ISAR	10.55	-	9.6–11.5 μm	25°
1	PMW	EMIRAD-C	_	7.05	7.0365–7.0635 GHz	55°
1	PMW	EMIRAD-X	-	10.69	10.59–10.79 GHz	55°





Poster: "Shipborne Intercomparison of TIR and PMW Instruments for SST Measurements"

#### Future plans

- Continue the high latitude FRM SST collection and validation of the SLSTR SST products
- Working on optimizing DMI ISARs
- Collect more data from scientific campaigns for other ship routes and for IST
- Spatial temperature variability assessments

# Thank you



Danish Meteorological Institute